# chessie Nature

# Open Meeting 12 November 2013

Itail

Photo: John Robertson

- Introduction to Advisory Committee
- Trail Background
- Near Term Projects
- Future Initiatives
- Keeping in Touch
- Q&A

- Introduction to Advisory Committee
- Trail Background
- Near Term Projects
- Future Initiatives
- Keeping in Touch
- Q&A

# Advisory Committee

- Established June 2013
- Advises the Superintendent of VMI with respect to establishment and implementation of guidelines for trail design, construction, use, maintenance and promotion
- Provides a balanced approach between and among various trail users' and private land owners' interests
- Forum for continued community input in the safe and sustainable use of the trail's natural and cultural resources

# **Advisory Committee**

Groups Represented:

- Virginia Military Institute (VMI)
- Rockbridge Area Conservation Council (RACC)
- Rockbridge County
- City of Lexington
- City of Buena Vista
- Private land owner

- Introduction to Advisory Committee
- Trail Background
- Near Term Projects
- Future Initiatives
- Keeping in Touch
- Q&A

# **Brief History**

- Pre-1850's to 1870's canal system
- 1880's to 1960's C&O Railroad
- 1978 deeded to Nature Conservancy
- 1979 deeded to VMI Foundation, became rail trail
- 2009 deeded to VMI
  - "shall forever be used solely for recreational, educational, and aesthetic purposes"
  - "shall forever be kept and maintained entirely in its natural state"

### **Acquisition Activities**

- Trail clean up
- Environmental Site Assessment
- Recreational Trails Program grant
  - Approved for funding
  - Funding to be released upon successful environmental screening

#### Trail Maintenance

- VMI, with the VMI Foundation, maintains a small endowment for maintenance:
  - Annual routine maintenance
  - Storm recovery
  - Summer mowing contract

# Trail Use Guidelines



The trail passes through and along private property. Please respect the rights of the property owners by remaining on the trail at all times.

- Trail is open dawn to dusk
- Pets must remain on a leash at all times
- Clean up after your pets
- Do not litter
- No Firearms

# www.vmi.edu/chessie



#### VIRGINIA MILITARY INSTITUTE

NO ORDINARY COLLEGE. NO ORDINARY LIFE.

ABOUT	ACADEMICS	ADMISSIONS	CADETS	MILITARY	ATHLETICS	LIBRARY & ARCHIVES	GIVE	

Chessie Nature Trail	>
About the Trail	>
History of the Trail	>
The Area	>
Plants and Wildlife	>
Trail Log	>
Gallery	>
References	>
Trail Visitor Comments	>

Contact Information




#### Chessie Nature Trail

The Chessie Nature Trail is a seven-mile, year-round public access walking trail between Lexington and Buena Vista, located along the former Chesapeake and Ohio Railroad right of way. The trail has a relatively flat grade with a gravel and dirt surface. There are currently no consistent mile markers or facilities on the trail, so plan a visit accordingly. Ticks are also fairly common in this area during warmer months; be sure to wear appropriate clothing and check thoroughly for ticks after returning from the trail.

Visit our trail listing at AllTrails.com, where you can download their smartphone app to rate the trail, log your trip with GPS, and upload photos for other visitors to see! Hikers may also want to bring along a copy of the *Field Guide to the Chessie Nature Trail* (published in 2009 by the Rockbridge Area Conservation Council) to learn more about the history and environment in the area of the trail.

P: (540) 464-7357



#### Acknowledgements and References

Special thanks to all of the individuals and organizations who contributed time and extensive knowledge to this page, including

Philip de Vos, Virginia Canals and Navigations Society Peggy Dyson-Cobb Dr. David Harbor, Washington and Lee University geology department Don Hasfurther, Historic Lexington Foundation Dr. John Knox, Washington and Lee biology department Col. Kenneth Koons, Virginia Military Institute hstory department Dr. Paul Low, Washington and Lee geology department Katie Letcher Lyle Laura Neale, Rockbridge Bird Club Dr. Michael Pelton, University of Tennessee Department of Forestry, Wildlife, and Fisheries Wendy Richards, Rockbridge Bird Club Col. Richard Rowe, Virginia Military Institute biology department Rockbridge Historical Society Alexia Smith, Rockbridge Bird Club Dr. Edgar Spencer, Washington and Lee geology department Lisa Tracy, Chair, Chessie Trail Committee, Rockbridge Area Conservation Council Dr. William Trout III, Virginia Canals and Navigations Society Virginia Canals and Navigations Society Washington and Lee archaeology department Tom Kastner Steve Harrington

- Introduction to Advisory Committee
- Trail Background
- Near Term Projects
- Future Initiatives
- Keeping in Touch
- Q&A

#### Near Term Improvements

- Improve mile markers
- Improve/new signs at trail heads
- Replace gates
- Develop official parking areas (2)

• Mile markers



#### • Trailhead signs





The fast is maintained by Well and to management the Nation Conservativy and the Realistings Area Conservative Council

#### • Interpretive signs



#### CANAL NAVIGATION AND THE IRON INDUSTRY

Before railroads, a watery highway for goods

Rockbridge County has been a center of the iron industry since Grant's Furnace, the first iron fumace west of the Bkae Ridge, was built in 1780. The county's rivers had a lot to do with the development of the iron industry. Water power worked the bellows that finned the flames at foundries to melt the iron ore to make pig iron. Water power also powered the tilt hammens that shaped the pig iron into wrought iron bars at forges.

Ironmasters promoted the development of river navigation and canals to bring raw materials and supplies and take their products to market. Iron from Rockferidge was taken down the North (now Murry) River and the James River as fir away as Richmond. The North River Navigation Co. was chartered in 1840 to improve the North River from its confluence with the James upstream to Lexington. Construction began in 1851, and in 1857 the faitering North River Navigation Co. was taken over by the James River & Kanawha Co. The system was completed as far north as Lexington by 1860 and continued to operate during the Civil War, when the remains of Stonewall Jackson were brought home on the system for burial in Lexington.

Two floods in 1870 and 1877 extensively damaged the canal system and in 1881, the Richmond and Allegheny Railroad Co. purchased the real estate and facilities of the James River and Kanawha Co. on the North River.

The blue line shows the course of the North (lisury) filter trom its confluence with the James River at Balcony Falls to the head of navigation at Codar Grove.

Iron furneo

Look or dam

Credit: But adapted from The Mary Flow After, (#282) WES Trust 81, Wayrin Ganah Antegastron: Delety and Linkwards, Danadi W, Nach River Canal System; (#281), Hebric American Explorating Record, MAER Ro. Med F. Robum controls; MAER. May adapted from USGE Bornhub rosp. Langright, No. Sudansyk (#281).



The remains of the Clenwood Furnace can still be seen beside Virginia 750 in Arnold's Valley near Natural Bridge, it is typical of the foundries which once dotted the region.




A nineteenth centry engraving showing a canal on the James Filver near the mouth of the North River.

This marker sponsored by Voginia Military Institute, the Nature Conservancy, the Rochbridge Area Conservation Council and the Voginia Canads & Navigations Society.

• Gates (at edges of pasture)





#### • Bollards (to impede motor vehicles)

Figure 15 Option 1 is a padlockoperable folding bollard. It folds to within five inches of the top of the concrete base. Photo by TrafficGuard Direct.



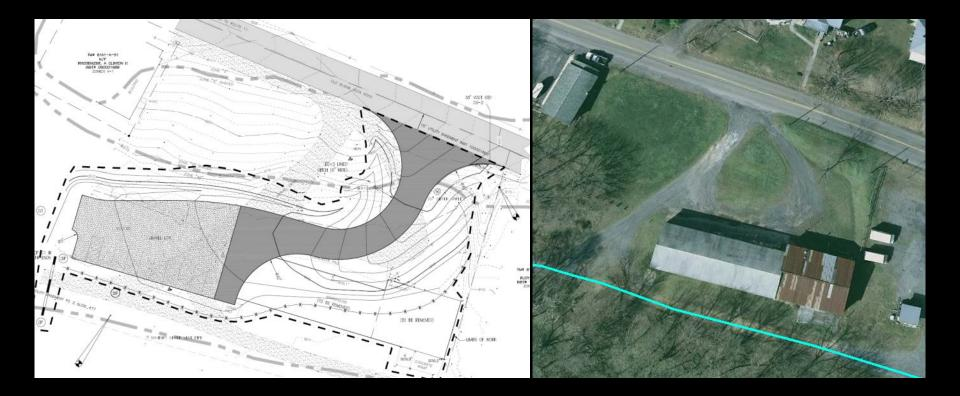


Vehicles can drive over collapsible bollards without completely removing the bollard from the ground. Courtesy of Roanoke Valley Greenways.

Official parking areas



• Official parking areas



- Introduction to Advisory Committee
- Trail Background
- Near Term Projects
- Future Initiatives
- Keeping in Touch
- Q&A

#### **Future Initiatives**

- Demolish storage shed
- Replace West Pedestrian Bridge
- Replace South River Bridge
- Finish connection to Buena Vista

Mill Creek Entrance

Jordan's Point Park Demo Shed

Ped Bridge

Reid's Lock and Dam

South River Confluence - Bridge Out Replace South River Bridge

> Connection • to BV Zimmerman's Lock

#### West Pedestrian Bridge



### West Pedestrian Bridge



- Introduction to Advisory Committee
- Trail Background
- Near Term Projects
- Future Initiatives
- Keeping in Touch
- Q&A

# Calendaring

- Walks: provide heads-up as a courtesy
- Large events: contact us to deconflict with marches
  - Portable toilets may be required

### Communication

 Funnel ideas and questions through representative group

Check list for accuracy of contact information

• Web site form



#### VIRGINIA MILITARY INSTITUTE

NO ORDINARY COLLEGE. NO ORDINARY LIFE.

ABOUT	ACADEMICS	ADMISSIONS	CADETS	MILITARY	ATHLETICS	LIBRARY & ARCHIVE	S		GIVE
Chessie Na About the T History of t The Area	īrail	> > > >				CI	HESSIE NAT	URE TRA	siL.
Plants and	Wildlife	>							
Trail Log		<sup>&gt;</sup> Tra	il Visit	or Con	nments				
Gallery		>							
References		Submit o	omments/ ques	tions in box belo	w.				
Trail Visitor	Comments	<b>N</b>	accessing this for our referen		code on the trail an	d reporting damages, ple	ase allow the QR co	de to record yo	our GPS

#### Contact Information

P: (540) 464-7357

Physical Plant Virginia Military Institute Lexington, VA 24450



Webcams | Directories | MyVMI

- Introduction to Advisory Committee
- Trail Background
- Near Term Projects
- Future Initiatives
- Keeping in Touch
- Q&A